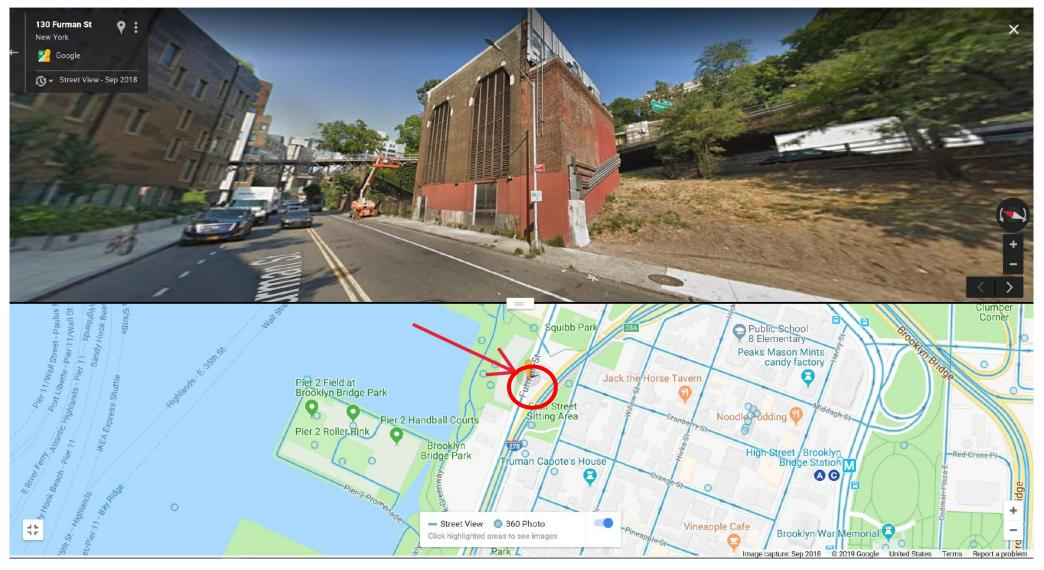


# NYC Transit Infrastructure In Project Area



**BQE Map with NYCT Facilities** 




Furman Street at Cranberry, #6332

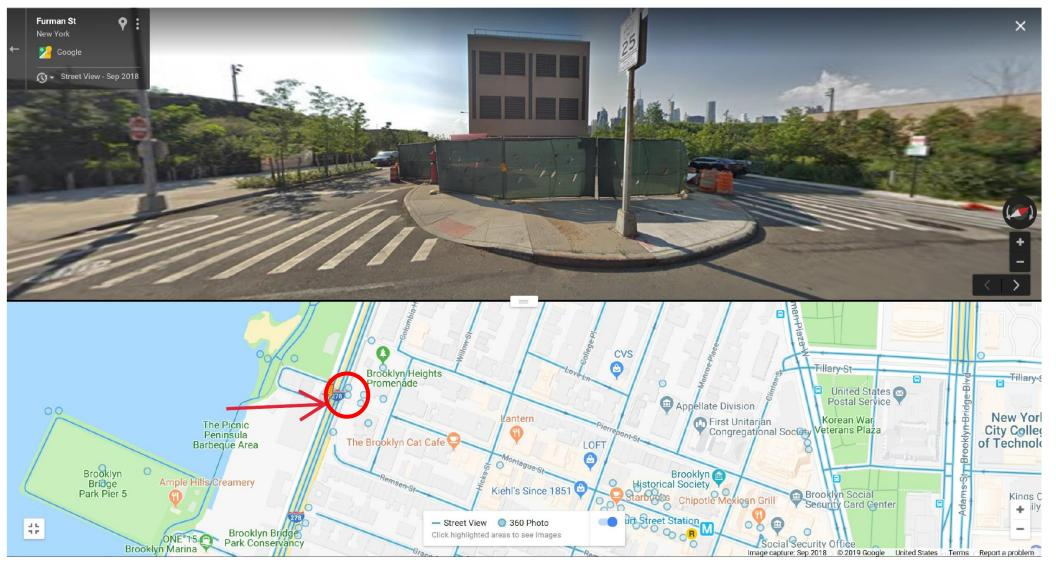


Furman Street at Clark, #7230

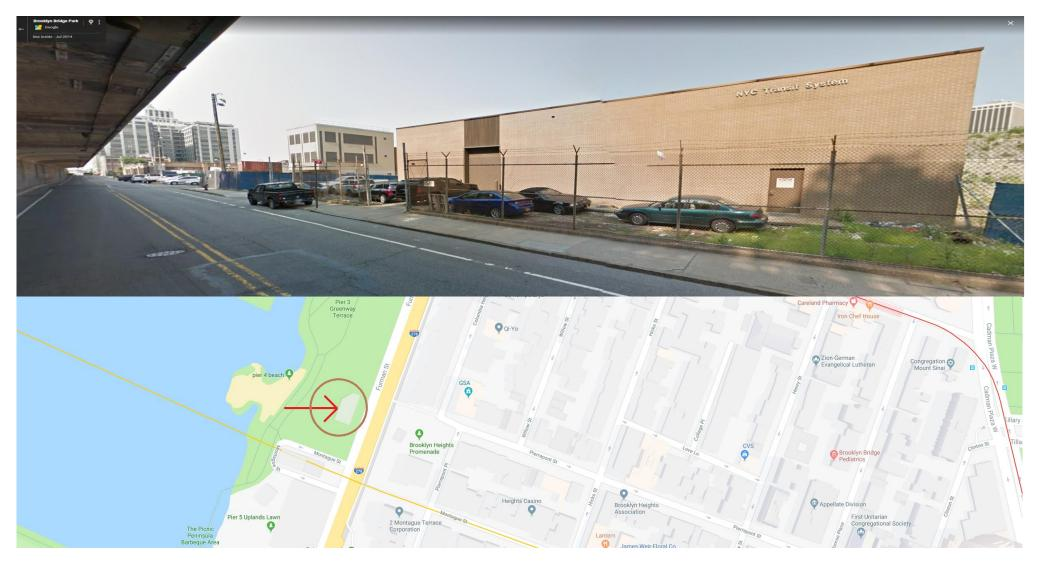




Clark Street NYCT Infrastructure



Furman Street at Montague, #5105



Pierrepoint-Furman Street Substation, supplies 2,3 Train




Montague-Furman Street Substation, supplies R Train

# NYCT Facilities: Substations

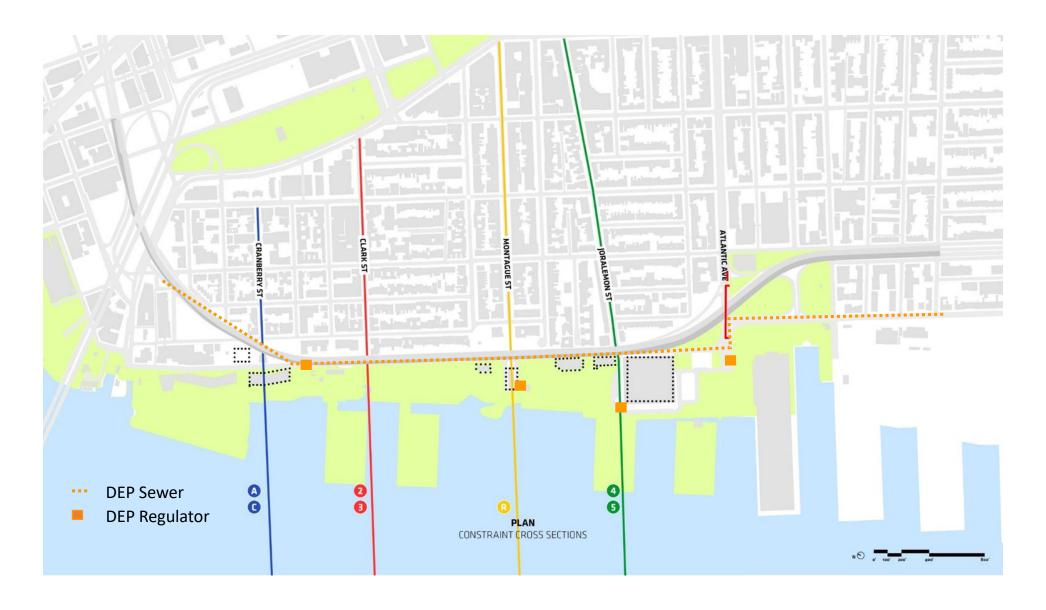




### NYCT Facilities: Fan Plants



#### DEP Infrastructure



#### <u>DEP Infrastructure – Project Considerations:</u>

- 10 foot interceptor sewer requires either protection or relocation
  - Further analysis will determine which is necessary and feasibility of both options
- Relocation, if necessary, would likely be under Brooklyn Bridge Park and would require a major capital project.


#### DEP Infrastructure – Maintenance Needs/Access:

- Interceptor: Cleaned every 2-5 years with Vactor Truck. Requires access to manholes every 300 feet and at least 20 feet vertical clearance.
- Regulator: Monthly physical inspections; cleaning/repairs 2-3 times per year.
- Water Mains/Sewers: Infrequent maintenance based on complaints; need 24/7 accessibility.



#### Interceptor Relocation Example

As presented to the BQE Expert Panel for informational/background purposes only https://bqe-i278.com/en/expert-panel/documents





**Interceptor Construction** 



As presented to the BQE Expert Panel for informational/background purposes only Bridge Vn https://bqe-i278.com/en/expert-panel/documents Clumber Bridge Park 2 Corner **Trinity** Hillside Park Park Golconda Playground Brooklyn Bridge Park Brooklyn Heights Promenade Adam Yauch Park Atlantic Avenue Van Voorhees Playground **Public Open Space** Adjacent to the BQE